MAR 20140003: CLEARWATER

Clearwater-A report on Shale and Sandstone exploration in Clearwater, South West Alberta.

Received date: Mar 05, 2014


Public release date: Feb 08, 2015

DISCLAIMER

By accessing and using the Alberta Energy website to download or otherwise obtain a scanned mineral assessment report, you ("User") agree to be bound by the following terms and conditions:

- a) Each scanned mineral assessment report that is downloaded or otherwise obtained from Alberta Energy is provided "AS IS", with no warranties or representations of any kind whatsoever from Her Majesty the Queen in Right of Alberta, as represented by the Minister of Energy ("Minister"), expressed or implied, including, but not limited to, no warranties or other representations from the Minister, regarding the content, accuracy, reliability, use or results from the use of or the integrity, completeness, quality or legibility of each such scanned mineral assessment report;
- b) To the fullest extent permitted by applicable laws, the Minister hereby expressly disclaims, and is released from, liability and responsibility for all warranties and conditions, expressed or implied, in relation to each scanned mineral assessment report shown or displayed on the Alberta Energy website including but not limited to warranties as to the satisfactory quality of or the fitness of the scanned mineral assessment report for a particular purpose and warranties as to the non-infringement or other non-violation of the proprietary rights held by any third party in respect of the scanned mineral assessment report;
- c) To the fullest extent permitted by applicable law, the Minister, and the Minister's employees and agents, exclude and disclaim liability to the User for losses and damages of whatsoever nature and howsoever arising including, without limitation, any direct, indirect, special, consequential, punitive or incidental damages, loss of use, loss of data, loss caused by a virus, loss of income or profit, claims of third parties, even if Alberta Energy have been advised of the possibility of such damages or losses, arising out of or in connection with the use of the Alberta Energy website, including the accessing or downloading of the scanned mineral assessment report and the use for any purpose of the scanned mineral assessment report so downloaded or retrieved.
- d) User agrees to indemnify and hold harmless the Minister, and the Minister's employees and agents against and from any and all third party claims, losses, liabilities, demands, actions or proceedings related to the downloading, distribution, transmissions, storage, redistribution, reproduction or exploitation of each scanned mineral assessment report obtained by the User from Alberta Energy.





BURNCO Rock Products Ltd 200, 155 Glendeer Circle SE Box 1480, Station T Calgary, AB, Canada T2H 2P9 burnco.com Main 403 255 2600 Fax 403 255 0323



MAR 0 5 2014

ASSESSMENT REPORT

SHALE AND SANDSTONE IN THE CLEARWATER

BURNCO ROCK PRODUCTS, LTD.

PERMIT NUMBER:


9302020058

PART B & C

BURNCO ROCK PRODUCTS

FEBRUARY 27, 2014

Confidentiality Report End Date: February 6th, 2015




burnco.com Main 403 255 2600 Fax 403 255 0323



TABLE OF CONTENTS

1.0 Introduction	
1.1 Purpose	3
1.2 Scope	3
2.0 Summary	4
3.0 Work Performed	5
4.0 Results	5
5.0 Conclusion	5
6 0 PART C: MAP	6



burnco.com Main 403 255 2600 Fax 403 255 0323



1.0 INTRODUCTION

1.1 Purpose


BURNCO Rock Products Ltd. analyzed their mineral title claim in the Clearwater region of Alberta under permit number 9302020058. This report is written to explain the results of our exploration in regards to quality and logistical extraction of possible landscape rock deposits within this permit.

1.2 Scope

This report will explain plausibility of further expenditure on development or exploration of this claim. Logistic considerations are focused upon as leading factors in considering this site as a landscape rock quarry.



BURNCO Rock Products Ltd 200, 155 Glendeer Circle SE Box 1480, Station T Calgary, AB, Canada T2H 2P9 **burnco.com** Main 403 255 2600 Fax 403 255 0323



2.0 SUMMARY

This claim is covered by Permit number 9302020058 was examined by digging test holes with an excavator and was found that completing a road to mine the deposit will be complicated.



BURNCO Rock Products Ltd 200, 155 Glendeer Circle SE Box 1480, Station T Calgary, AB, Canada T2H 2P9 burnco.com Main 403 255 2600 Fax 403 255 0323



3.0 WORK PERFORMED

We mobbed in a small excavator as close to our designated site as possible. Excavator then travelled to where we wanted test holes to be dug.

Excavator dug four test holes. Going down approximately eight to ten feet to determine quality of material for landscaping use, It was determined that the materials could be used for landscaping depending on mining costs. Holes were filled in and levelled.

Feasibility of building a road needs to be analyzed so further study is required.

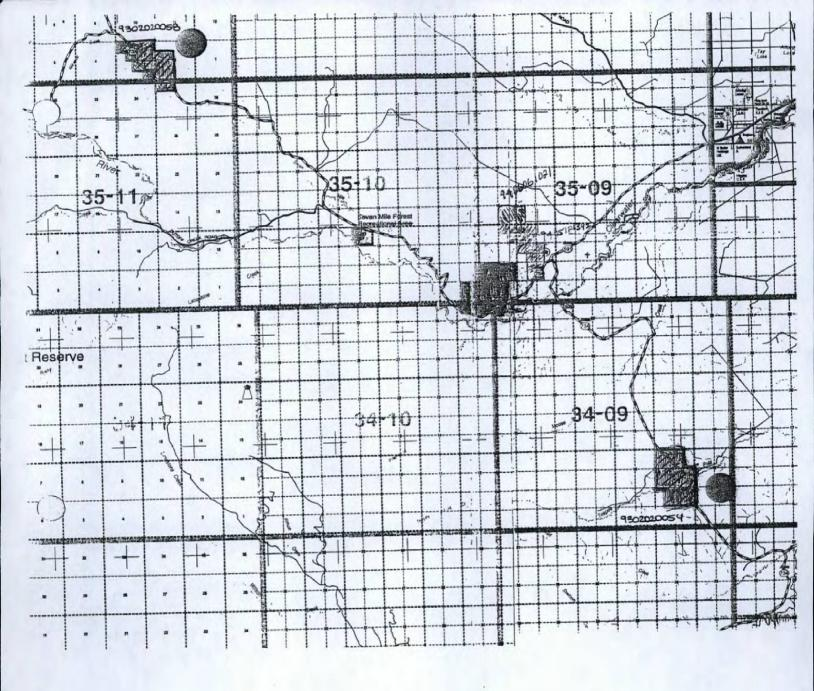
4.0 RESULTS

As of this date a decision on whether to proceed or quit has not been reached as costing is being compiled and studied.

5.0 CONCLUSION

The project has been put on hold to study the costs involved against the revenue that can be generated over a reasonable period of time. More study is required.

Bill Bakala BURCO Rock Products Ltd.



PAGE 6